Whey Pond

Survey Date: June 22, 2020 Last Surveyed: 2017 Survey Team: S.Aveson, C.Lloyd

Lake Description

Whey Pond is 117-acres and has 2.29-miles of shoreline. It is located in the town of Floodwood, Franklin County and lies in the St. Lawrence watershed. The team launched a canoe at the public launch in Rollins Pond Campground.

Aquatic Invasive Plant Presence

No invasive plants were detected.

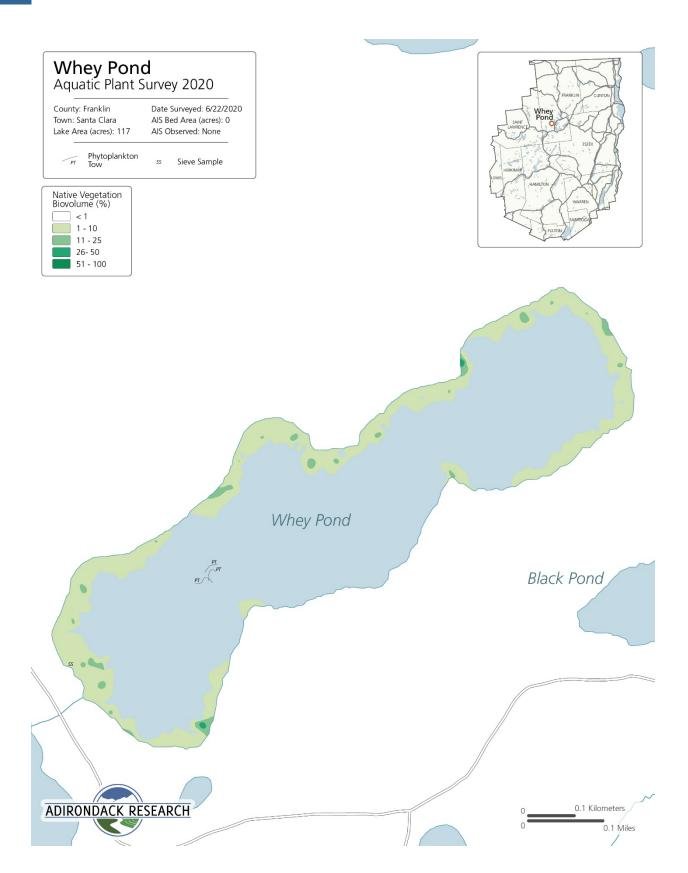
Native Plant Biota

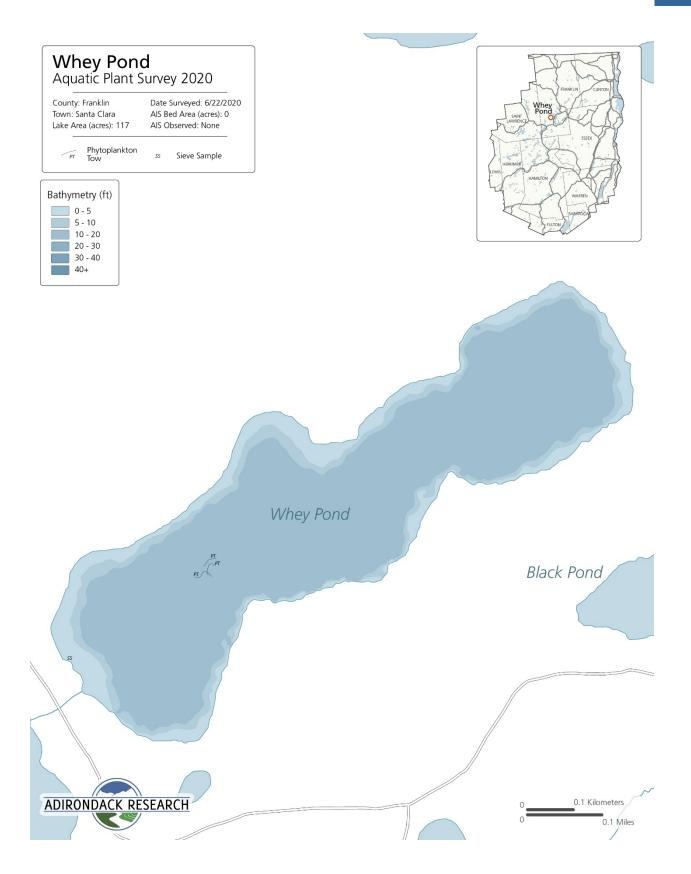
Comprehensive surveys of all native plants found within the reservoir were not prioritized in 2020 as this data had previously been collected in 2017. The following native plants were found: *Potamogeton robinsii* (Robbins' pondweed), *Nuphar variegata* (spatterdock), *Elodea canadensis* (common waterweed), *Brasenia schreberi* (watershield), *Eriocaulon spp.* (pipewort), *Nymphaea odorata* (whitewater lily), *Potamogeton amplifolius* (large-leaf pondweed).

Aquatic Invasive Animal Presence

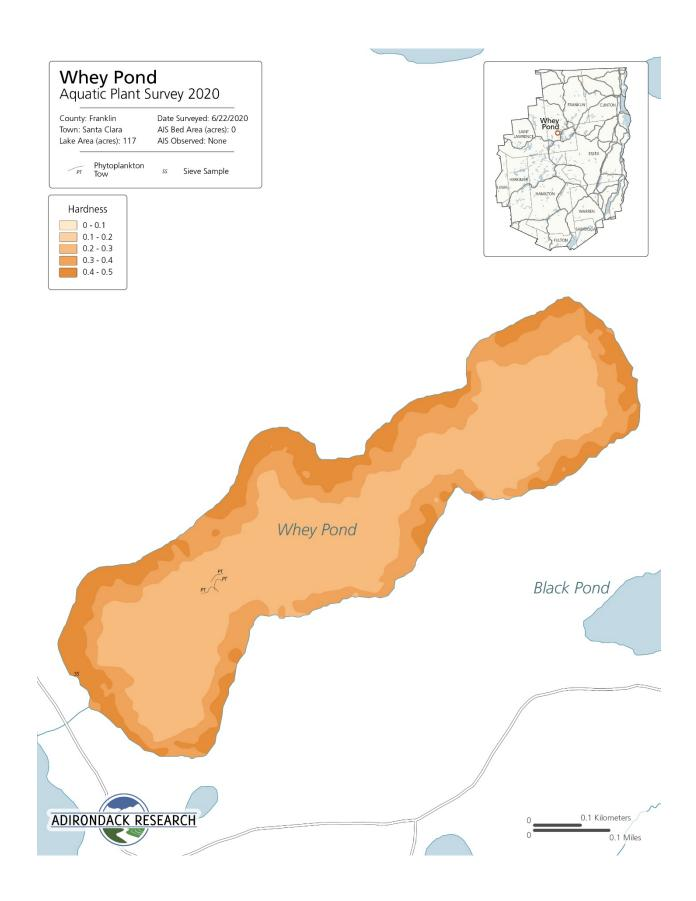
Sediment sieves were taken to determine the presence of *Corbicula fluminea* (Asian clams). None were found. Three plankton tows were also conducted with no invasive zooplankton detected.











www.adkres.org